School Boundaries Page 1 of 3

SCHOOL BOUNDARIES

Elementary Schools

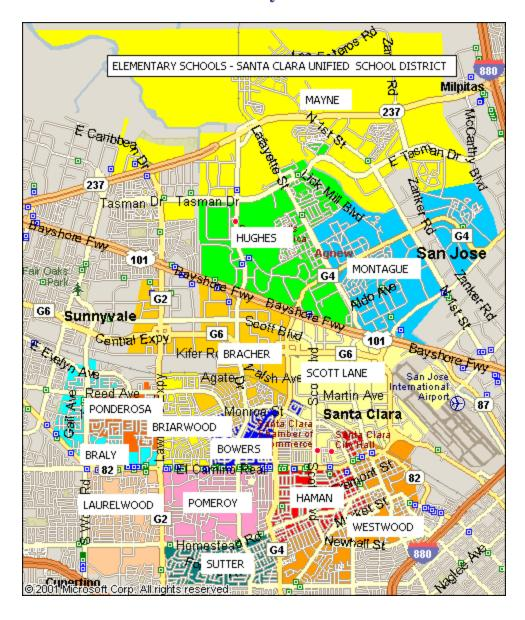
Middle Schools

High Schools

This Web Page contains low resolution maps of the school boundaries for the elementary schools, middle school, and high schools in the Santa Clara Unified School District. Clicking on the appropriate link (see above) will take you to the corresponding map. The maps are gif images. Below each general map is a list of individual schools. Click on the individual school to get a larger map or maps showing each individual school's boundaries.

A thank you to Parent Volunteer, Richard Downing, for creating all the map images.

Elementary Schools



Individual Elementary Maps

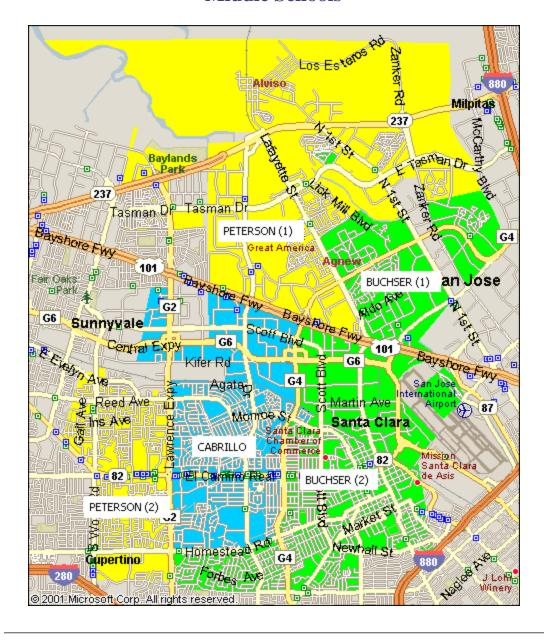
Bowers	<u>Bracher</u>	<u>Braly</u>
<u>Briarwood</u>	<u>Haman</u>	<u>Hughes</u>
Laurelwood	<u>Mayne</u>	<u>Millikin</u>
<u>Montague</u>	<u>Pomeroy</u>	<u>Ponderosa</u>

School Boundaries Page 2 of 3

Scott Lane	<u>Sutter</u>	Washington Open
Westwood		

Return to top of the page

Middle Schools

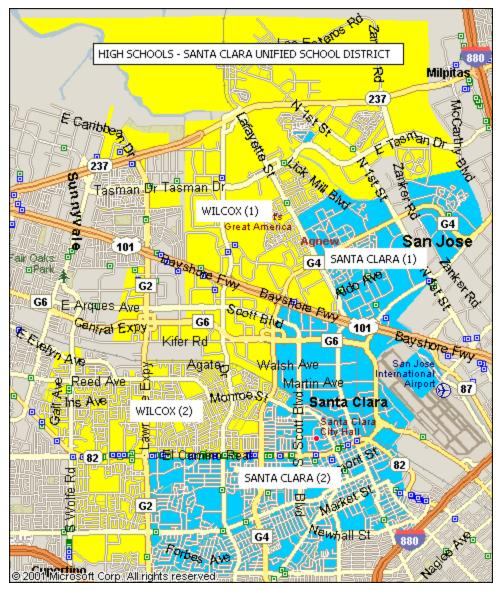


Individual Middle School Maps

Buchser 1	Buchser 2
<u>Cabrillo</u>	
Peterson 1	Peterson2

Return to top of the page

School Boundaries Page 3 of 3



Individual High School Maps

Santa Clara 1	Santa Clara2
Wilcox 1	Wilcox 2

Return to top of the page